
# **PRINCIPAL OFFICE**

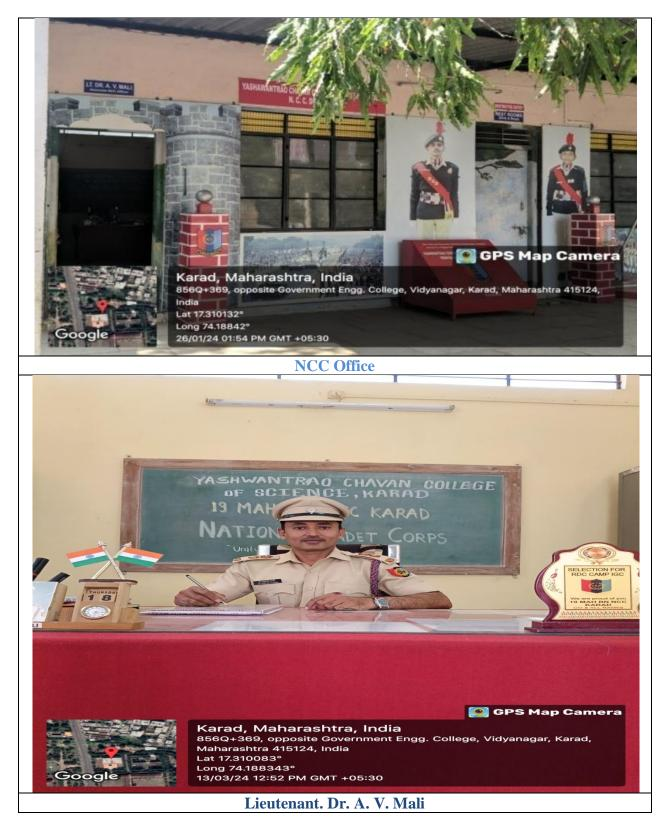


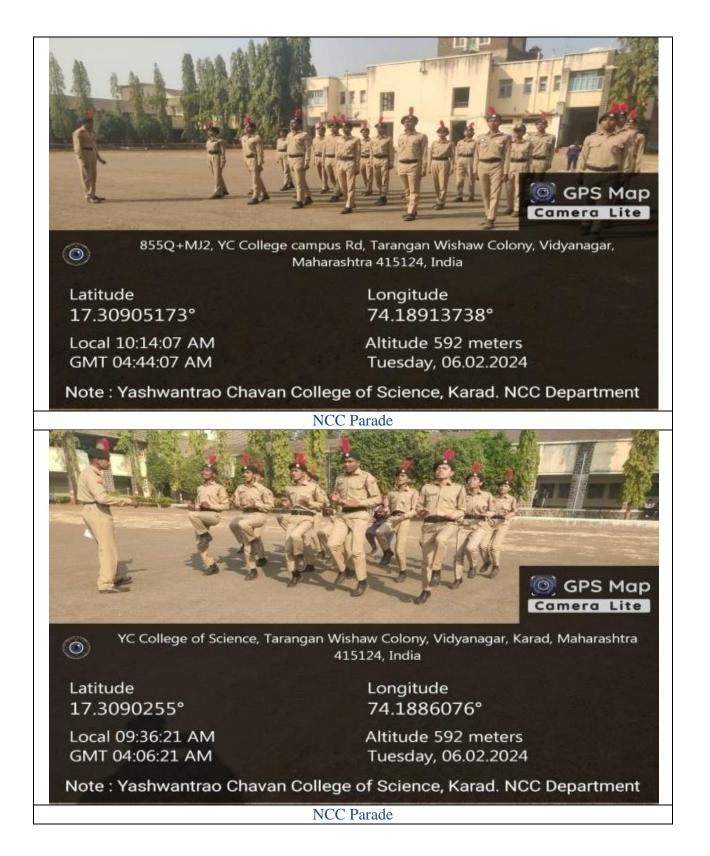
## NATIONAL SERVICE SCHEME





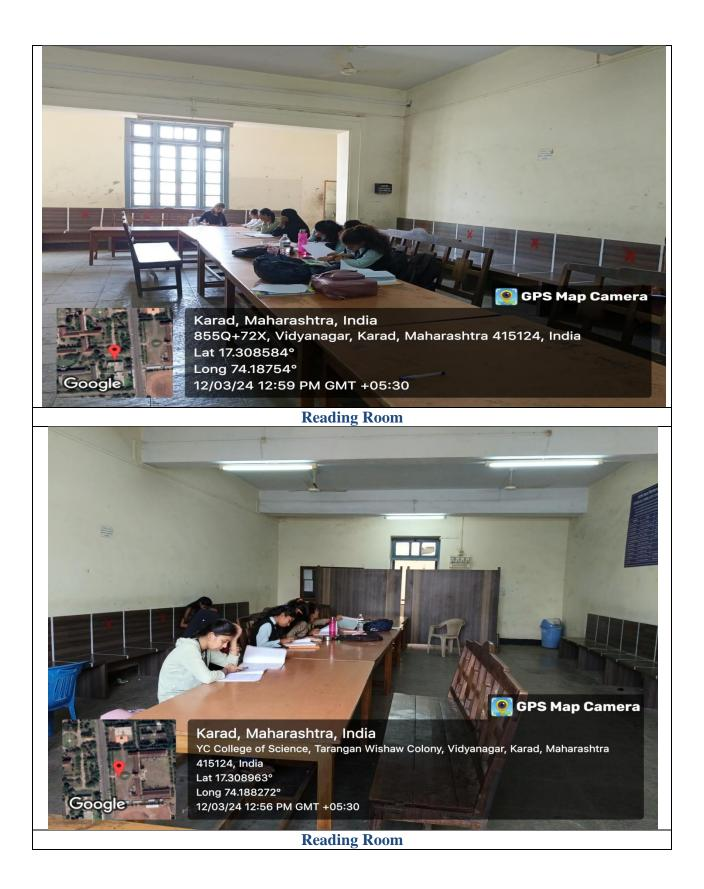
## NATIONAL CADET CORPS






## **LADIES ROOM**














# **BOTANICAL GARDEN**



# **POLY HOUSE**



# **COLLEGE CANTEEN**







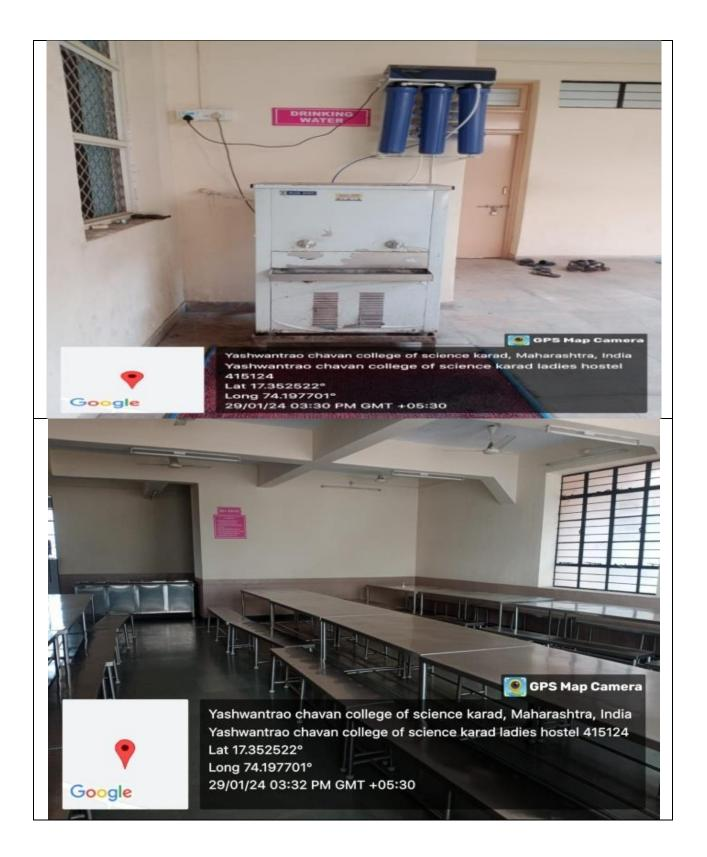
Vanvadi, Maharashtra, India 856Q+7GR, Vanvadi, Maharashtra 415124, India Lat 17.310213° Long 74.188628° 07/02/24 11:30 AM GMT +05:30

💽 GPS Map Camera


#### WOMEN'S HOSTEL

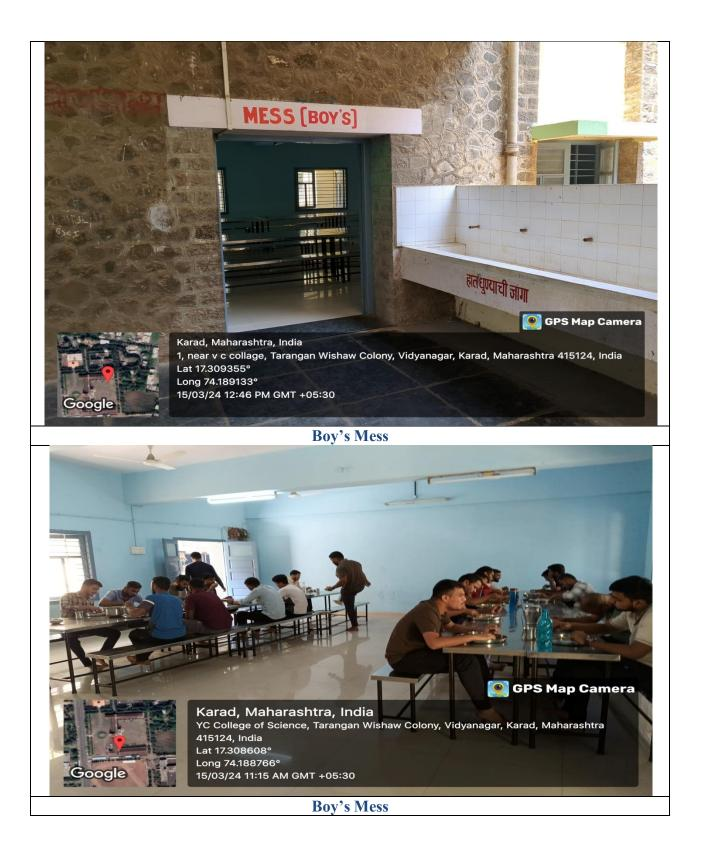




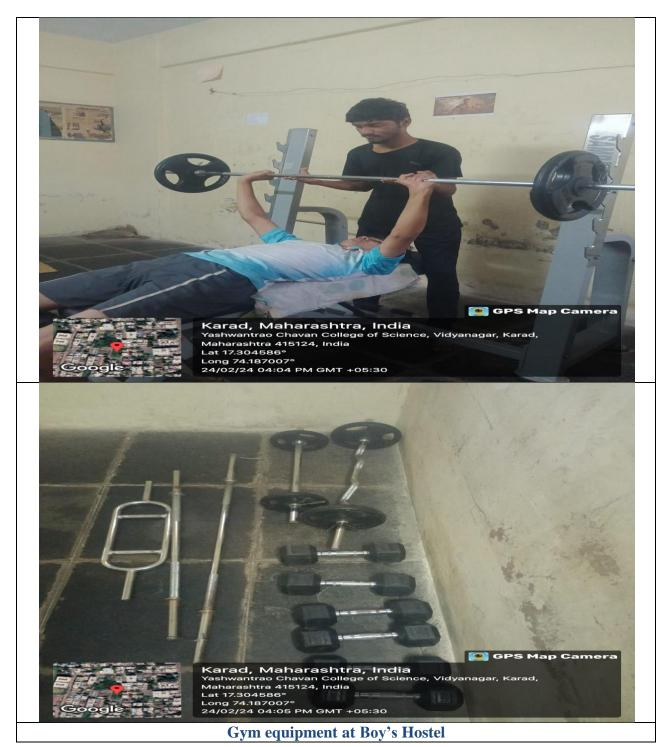


## **BOY'S HOSTEL**

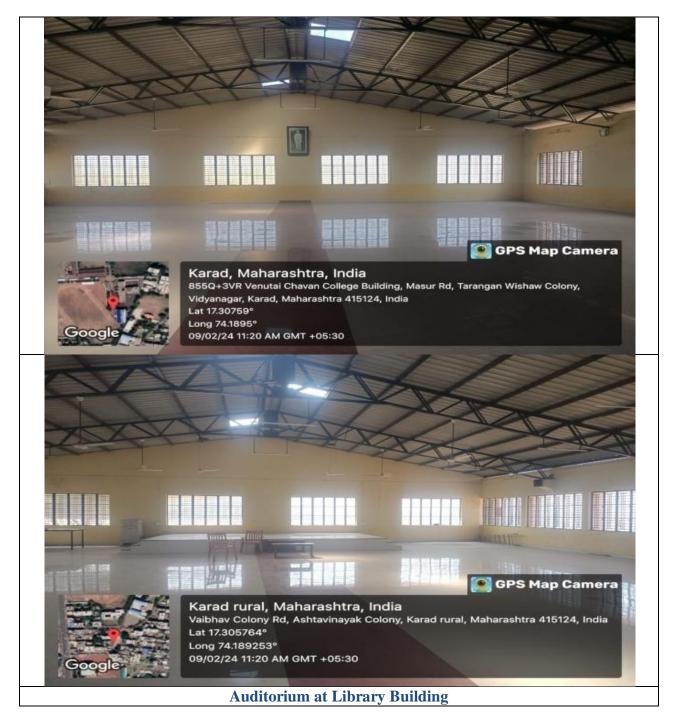




#### **GYM AT BOY'S HOSTEL**



# AUDITORIUM AND COFERENCE HALL





Lecture Hall Number 1- Conference Hall at Main Building

